











Map 11

-  Zoning
-  Cemeteries
-  Historical Lines
-  Private Roads
-  Streams
-  Map 11 Parcels
-  Neighboring Map Parcels
-  Wetland
-  Tie-in
-  Sublots Annotation

